
Matanuska-Susitna Borough



Alaska Smart Communities **Forum Transportation Projects Portal Overview** February 7, 2017



Matanuska-Susitna Borough Transportation Projects Portal



Matanuska-Susitna Borough Transportation Projects Portal

Agenda

- What Is The Problem?
- Goals
- Key Features
- Assembled Components
- Examples
- Key Next Steps
- Closing



What Is The Problem?

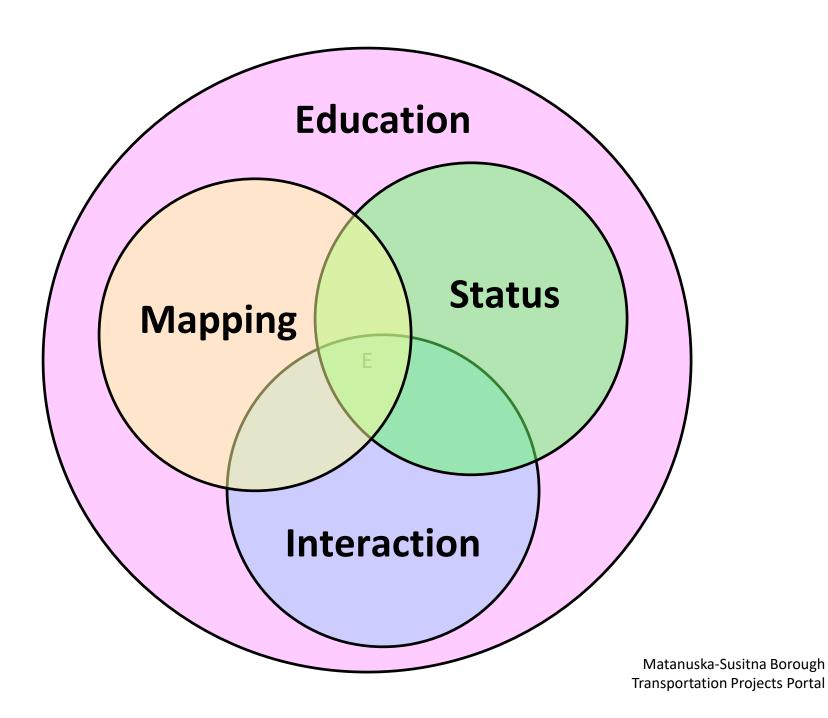
- No single location for the public to view all aspects of transportation projects
- Data available to public is not consistent across transportation projects
- A consolidated spatial view of transportation projects does not exist
- Public comment and notification is primarily a manual process
- Project Managers must update project data in numerous locations



Goal

- Facilitate public access to all transportation projects in the Borough
- Provide different access points, depending upon the perspective of the person making the inquiry
- Span the lifecycle of transportation projects from concept to planning through construction and major maintenance





Assembled Components

SharePoint

- Tabular Project Information
- Transportation Plans
- Planning Process Information

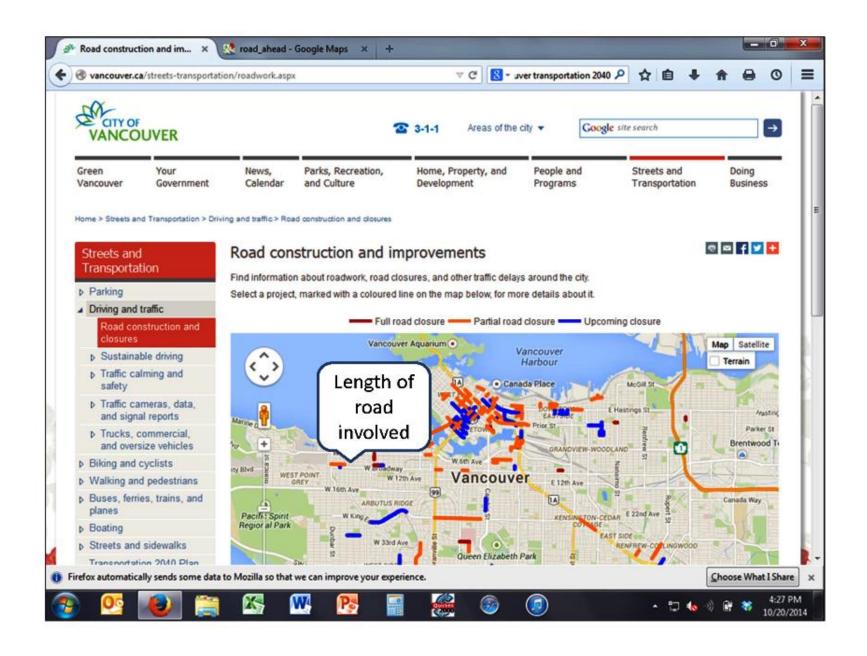
ArcGIS

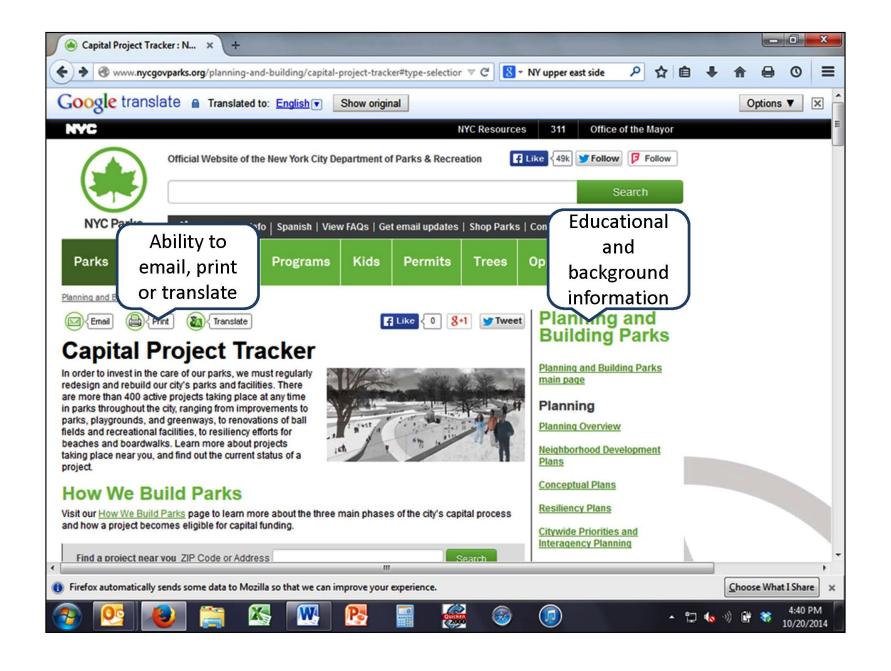
- Transportation Layers and Basemaps
- Project Shapefiles

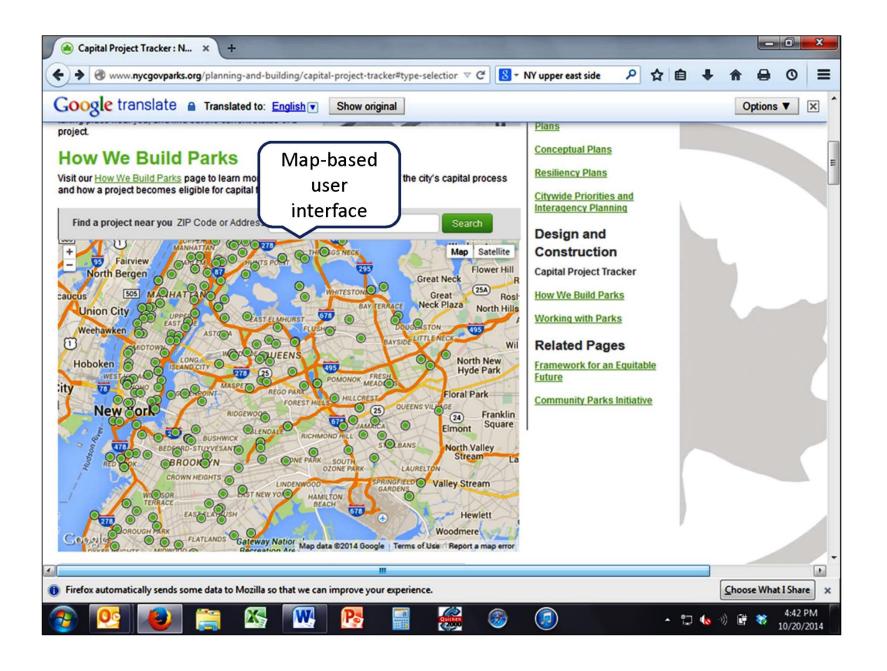
Web Front End

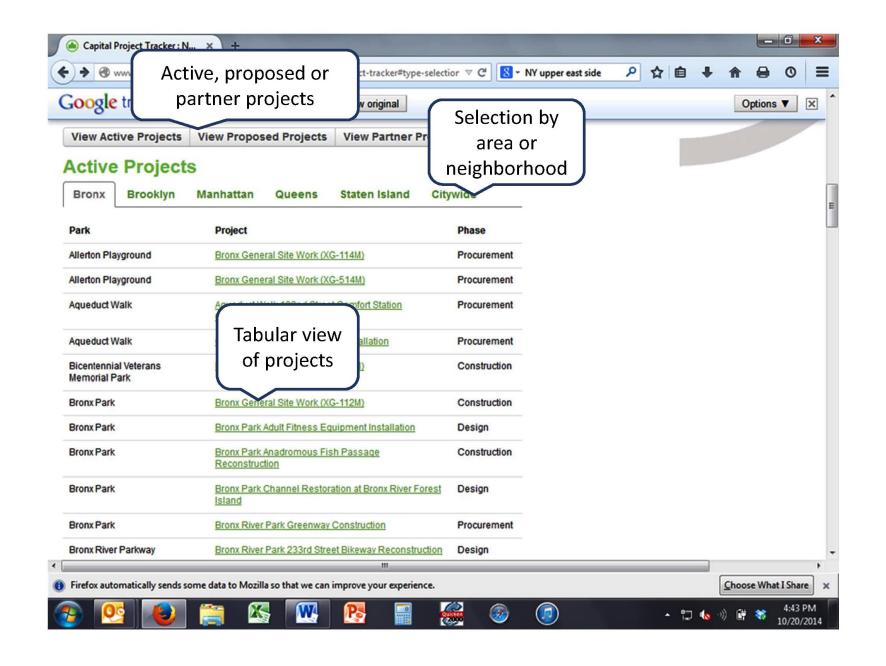
- Expose Data to Public
- Link From Borough Main Page

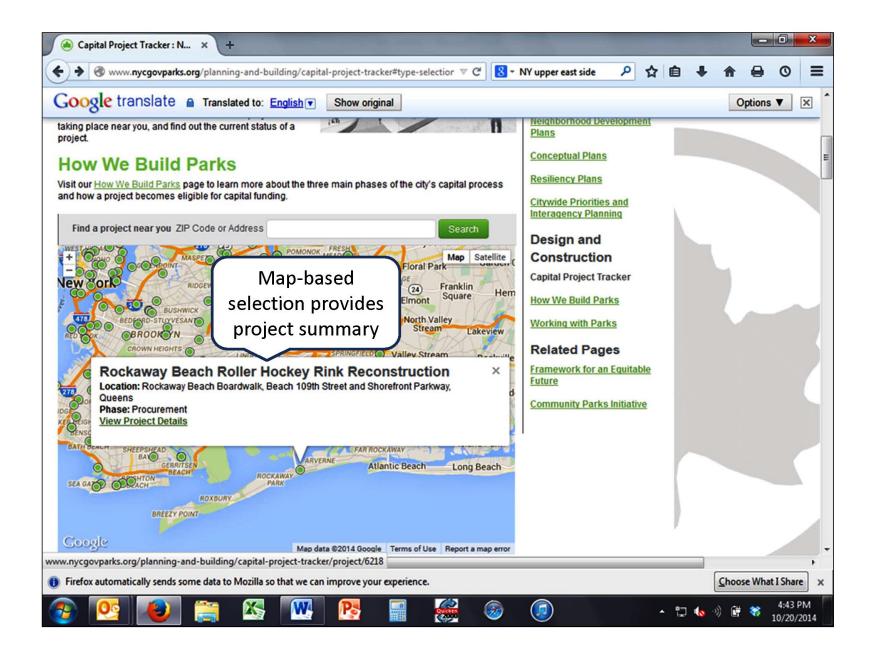


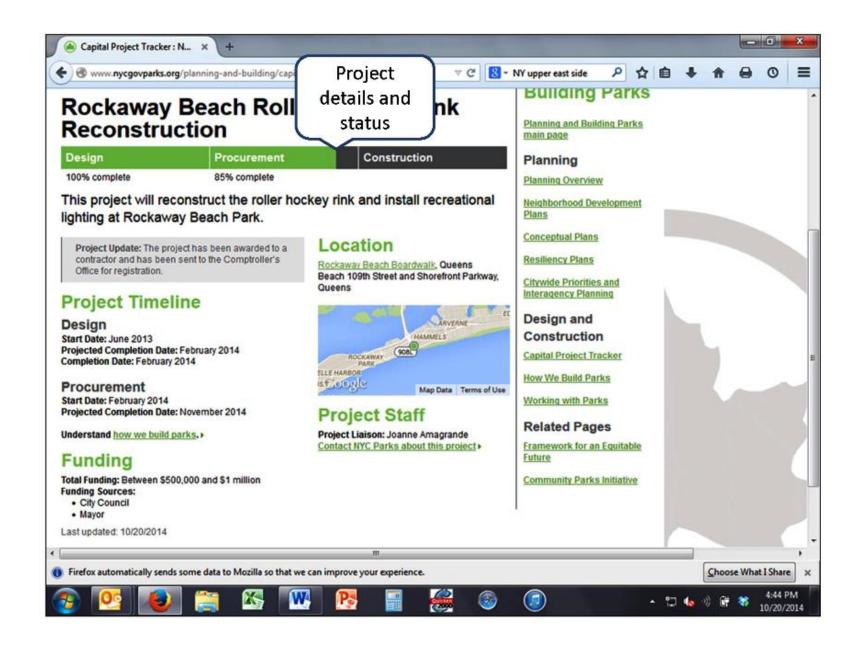


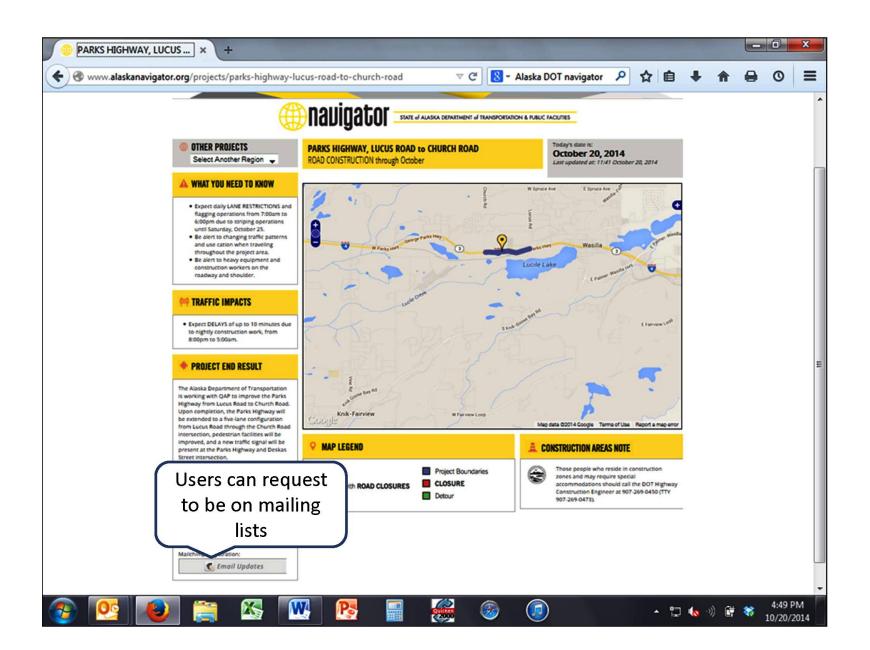












Where Are We Now?

SharePoint

- Project Management Pages Deployed
- Most Transportation Specific Requirements Identified

GIS

Most Basemaps and Project Shapefiles Already Exist

Process

Developing Data Integration and Update Process Flows





Matanuska-Susitna Borough Transportation Portal



Filters Lists

Status Phase Assembly Council Legislative Type RSA Year

How to Use This Site

How We Plan

Plans

Regional

Transportation

Community

Development

Other Plans

Other Documents

Planning Education

Projects



Filtered Project List

Project Name	Project Phase	Assembly	Council	Legislative	RSA	Туре	Year	Project Cost
Glenn Highway Bridges	Design	1st	Alpha	4th	Miller	Bridge	2017	\$3,000,000
Passmore Parkway	Construction	1st	Beta	4th	Debbie	Bridge	2016	\$6,250,000
Jessica Smith Highway	ROW	5th	Delta	5th	Singer	Road	2017	\$5,000,000
Brad Sworts Bypass	Design	3rd	Phi	4th	Builder	Road	2015	\$4,000,000
Sara Jansen Repaving	Complete	3rd	Gamma	7th	Planner	Road	2013	\$1,200,000
Joe Quickel Bridge Drainage	Planning	4th	Epsilon	9th	Nerd Boy	Bridge	2016	\$2,300,000



Sample Project Page

Project Scope

This section will contain the same project scope that appears on the fact sheet.

Project Status

This section contains the same project status that appears on the fact sheet.

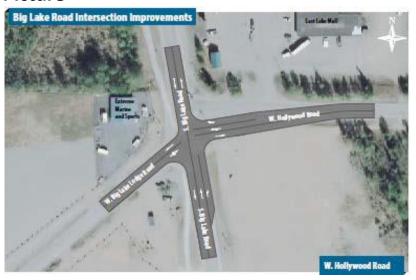
Follow this Project

Enter email below:

Project Costs

The section contains the same cost information that appears on the fact sheet.

Picture



Contact Information

This is the same information that appears on the fact sheet.

Closing

Questions?

Thank You